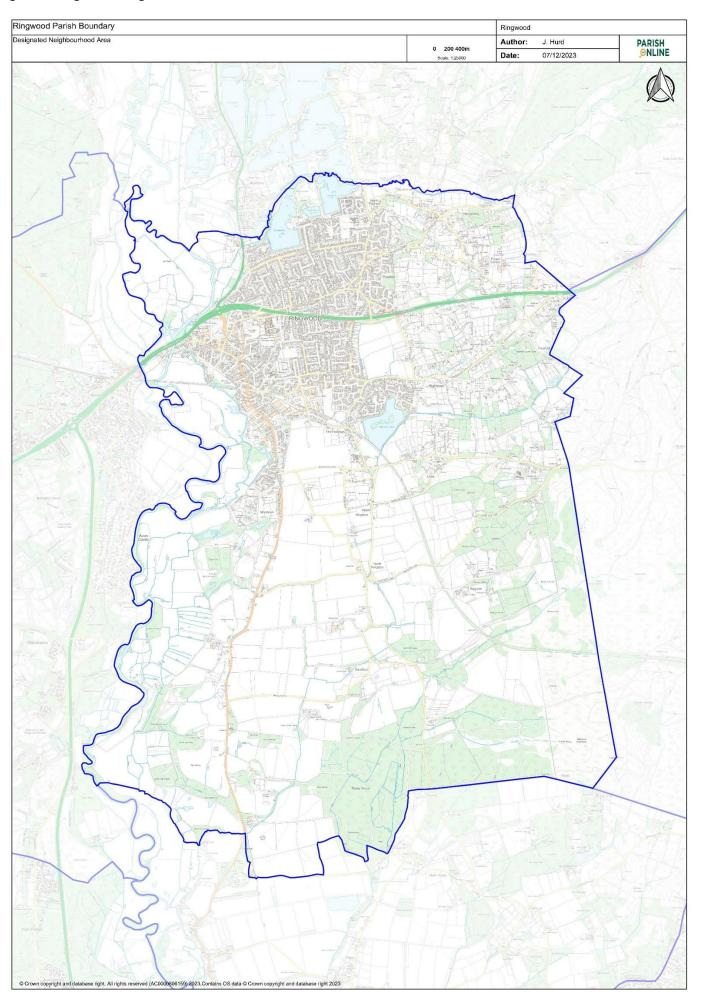
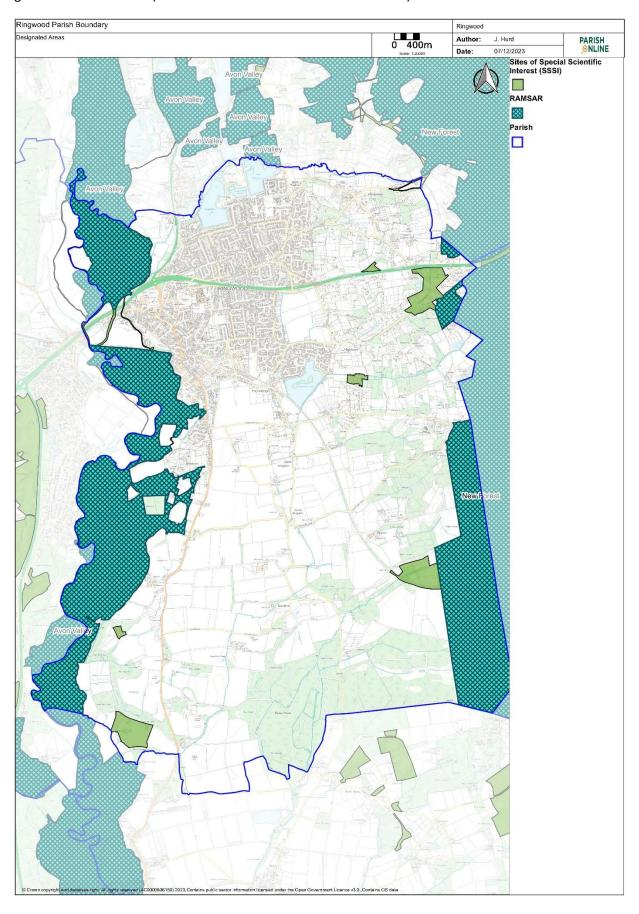
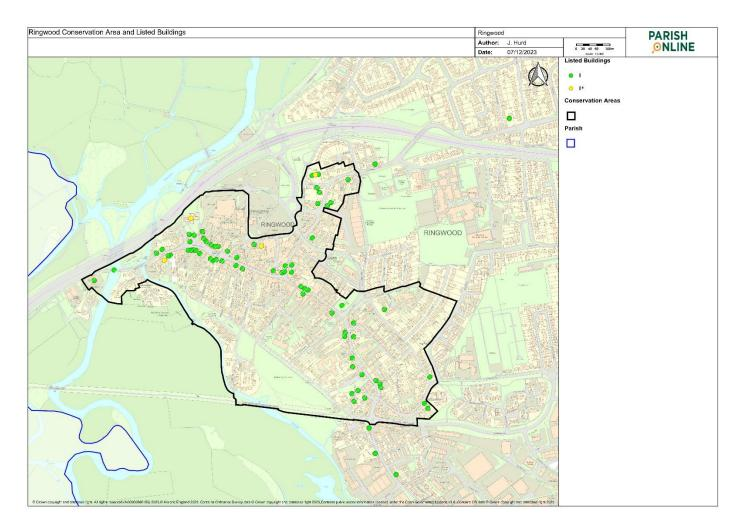
Page 6 – Designated Neighbourhood Area



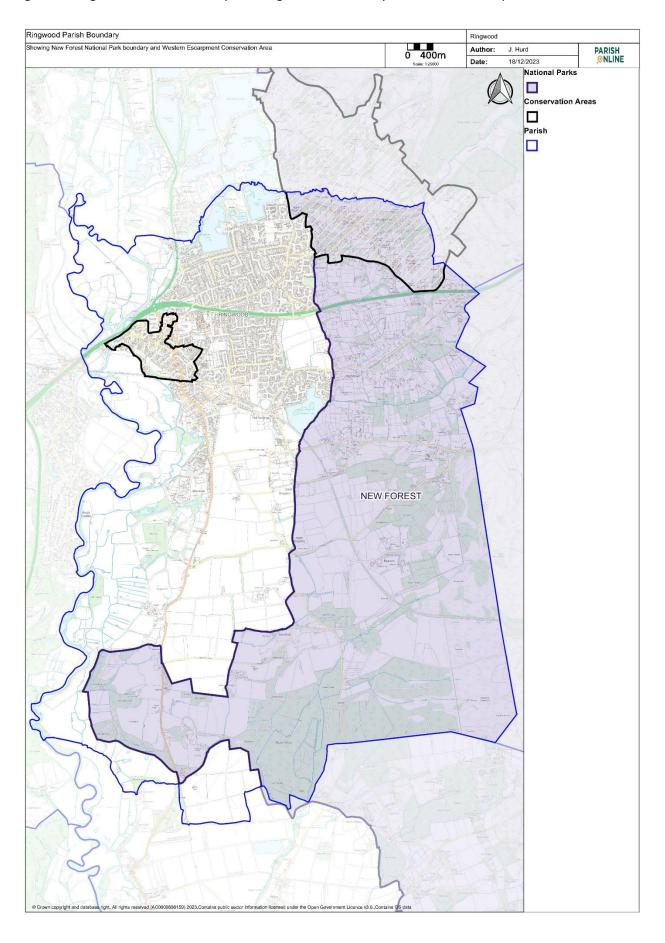
Page 9 – Protected Areas (SSSI and Ramsar nature conservation sites)



Page 9 – Ringwood Conservation Area and Listed Buildings



Page 12 – Ringwood Parish boundary showing NFNPA boundary and Western Escarpment Conservation Area



Page 14 – NFDC Local Plan Part 1: Key Diagram



<sup>©</sup> Crown copyright and database rights 2020 Ordnance Survey 10002622